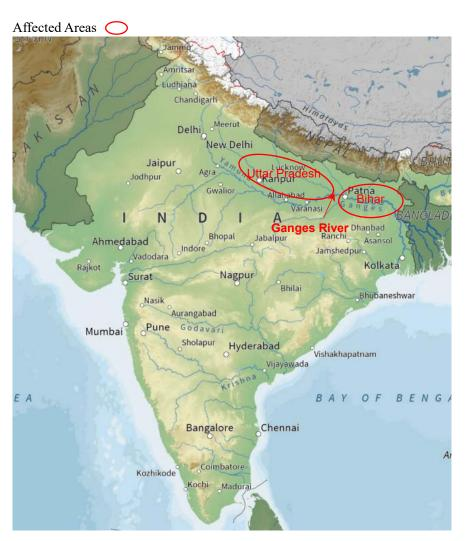
India (Ganges River basin) Monsoon FLOODS

Affected Areas	Ganges River Basin, India Uttar Pradesh and Bihar states	Death Toll	148
Period	Mid-September to Early October, 2019		
Outline	Highest monthly rainfall in 23 years led Ganges River and its tributaries to overflow. Uttar Pradesh and Bihar were hit by severe floods.	Missing	_

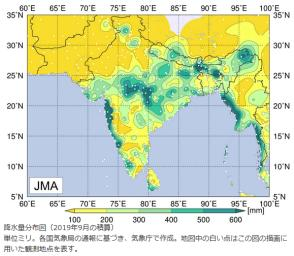
The above information is based on press release by media and government agencies.



Map: mapswire https://mapswire.com/countries/india/

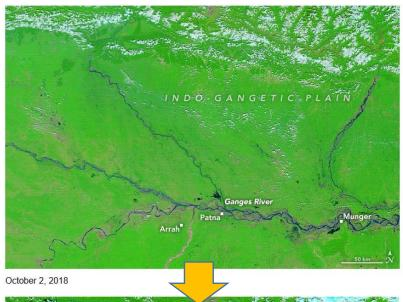


September 2019 Accumulated Rainfall (JMA)



Source: JMA https://www.data.jma.go.jp/gmd/cpd/monitor/extra/extra20191003.html

Flooding around the Ganges River in Bihar - Before After Images -



BEFORE Oct. 2, 2018



AFTER Oct. 7, 2019

Extreme rainfall covered many areas with knee-deep water.

October 7, 2019

Source: NASA Earth Observatory

https://earthobservatory.nasa.gov/images/145703/unusual-monsoon-season-causes-flooding-in-india

